

CONTROL POINT DETAILS	Station Number PSM 0076
Coordinate Information	
Geodetic	Grid
WGS 84	UTM Zone 43
Lat: 000° 42' 57.03"	E: 326308.7245
Long: 073° 26' 20.95"	N: 79151.4869
Ellp Height:	Orth Height: 1.430
Island Name : G.A. Maamendhoo	Date: 05-Mar-2014

Monument description & method of survey:

- Concrete casted insitu to a 1ft pvc pipe length 1m buried with 8" above ground, 1.5m s/s rod driven to ground as the centre mark. Monument labelled with s/s plate stating the point ID.

- Below 100mm

- GNSS Static Survey post Processing.

# General site condition & access:

- Islands main road (School and Office), roughly centre of the road.

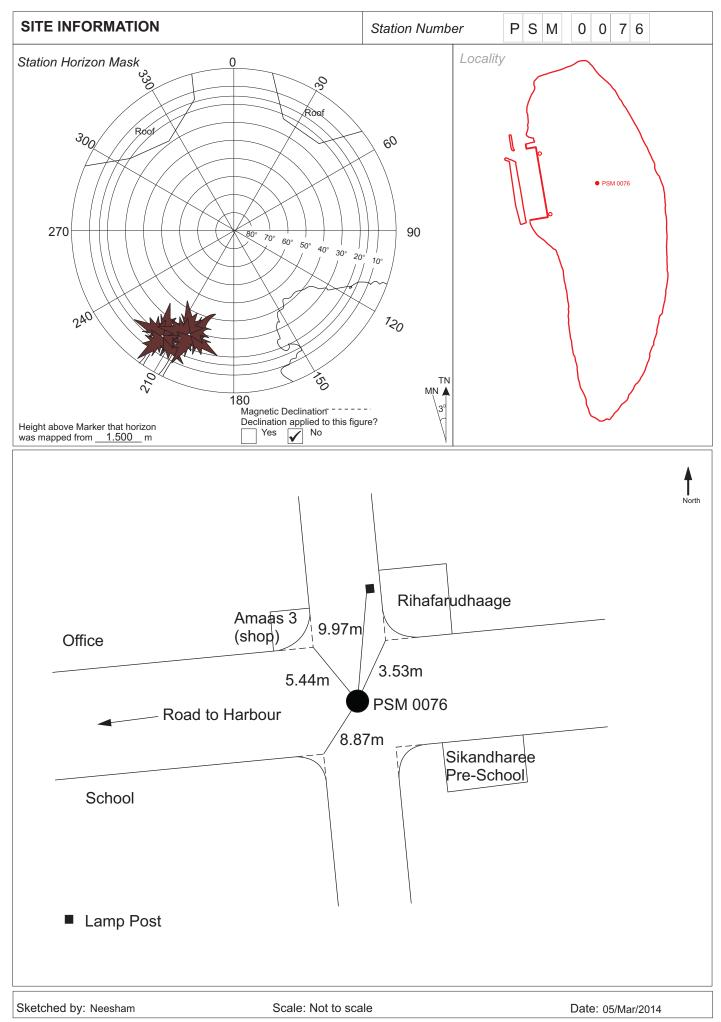
- Easy to access

### Owner: G.A. Maamendhoo Council



SOUTH VIEW

WEST VIEW



Maldives Land and Survey Authority, MINISTRY OF HOUSING AND INFRASTRUCTURE, Ameenee Magu, Maafannu, Male', 20392, Maldives, Office (PABX): +(960) 3004300, Fax: +(960) 3004301, Email: <u>survey@housing.gov.mv</u>, Web: <u>www.surveyofmaldives.gov.mv</u>



#### **CONTROL POINT DETAILS PSM 0077** Station Number **Coordinate Information** Geodetic Grid **WGS 84** UTM Zone 43 Lat: 000° 43' 00.77" E: 326085.5424 Long: 073° 26' 13.73" N: 79266.5611 Ellp Height: Orth Height: 1.193 Island Name : G.A. Maamendhoo Date: 05-Mar-2014

Monument description & method of survey:

- Concrete casted insitu to a 1ft pvc pipe length 1m buried with 8" above ground, 1.5m s/s rod driven to ground as the centre mark. Monument labelled with s/s plate stating the point ID.

- Below 150mm

- GNSS Static Survey post Processing.

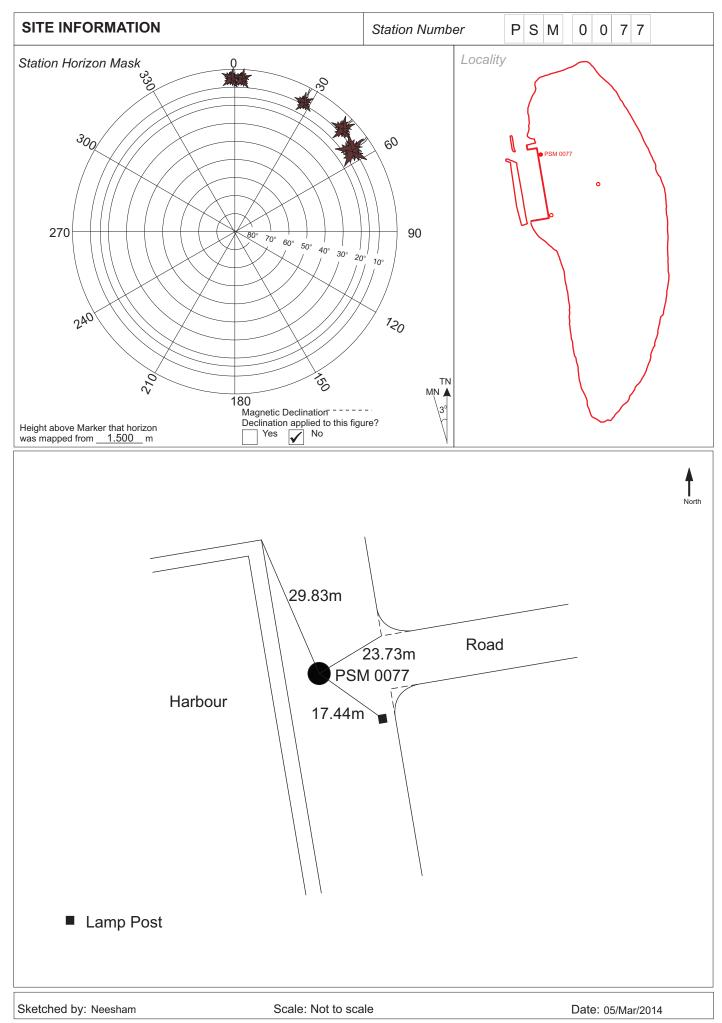
# General site condition & access:

- North side of the Harbour

- Easy to access

### Owner: G.A. Maamendhoo Council





Maldives Land and Survey Authority , MINISTRY OF HOUSING AND INFRASTRUCTURE, Ameenee Magu, Maafannu, Male', 20392, Maldives, Office (PABX): +(960) 3004300, Fax: +(960) 3004301, Email: <u>survey@housing.gov.mv</u>, Web: <u>www.surveyofmaldives.gov.mv</u>



#### **CONTROL POINT DETAILS PSM 0078** Station Number **Coordinate Information** Geodetic Grid **WGS 84** UTM Zone 43 Lat: 000° 42' 53.10" E: 326126.6744 Long: 073° 26' 15.07" N: 79031.0126 Ellp Height: Orth Height: 1.155 Island Name : G.A. Maamendhoo Date: 05-Mar-2014

Monument description & method of survey:

- Concrete casted insitu to a 1ft pvc pipe length 1m buried with 8" above ground, 1.5m s/s rod driven to ground as the centre mark. Monument labelled with s/s plate stating the point ID.

- Below 400mm

- GNSS Static Survey post Processing.

## General site condition & access:

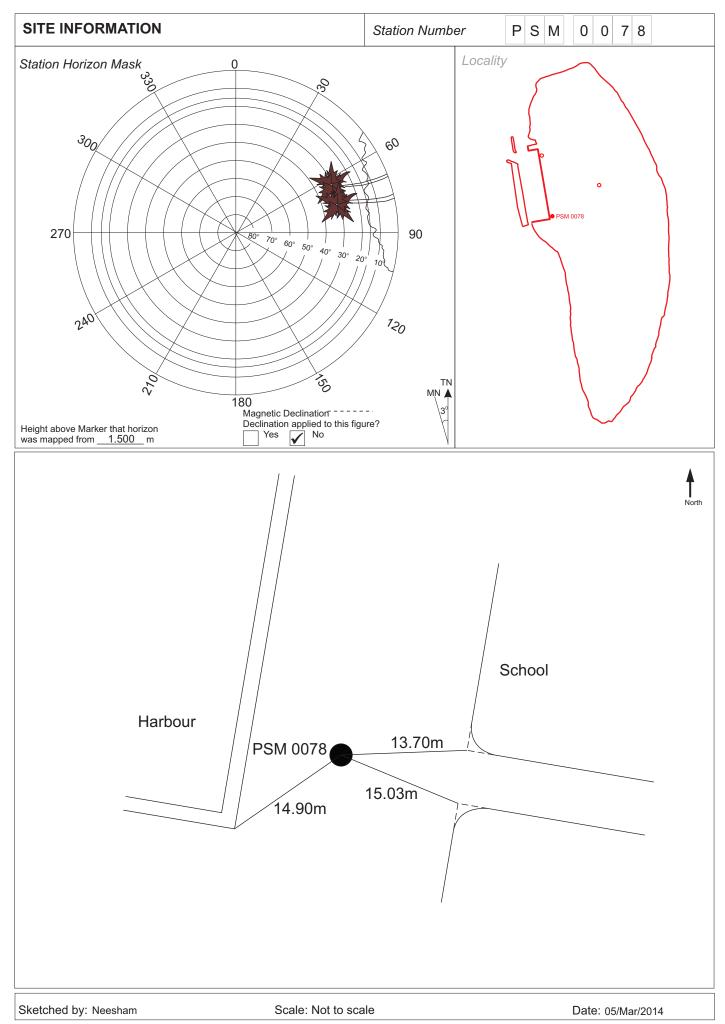
- South side of the Harbour. In front of small road opposite of the Harbour at south side

- Harbour adjacent road

- Easy to access

## Owner: G.A. Maamendhoo Council





Maldives Land and Survey Authority , MINISTRY OF HOUSING AND INFRASTRUCTURE, Ameenee Magu, Maafannu, Male', 20392, Maldives, Office (PABX): +(960) 3004300, Fax: +(960) 3004301, Email: <u>survey@housing.gov.mv</u>, Web: <u>www.surveyofmaldives.gov.mv</u>